Compiled by the Planning Policy, Projects & Heritage Team at Brighton & Hove City Council

# Toad's Hole Valley Supplementary Planning Document Draft SPD consultation report

May 2017



### **Contents**

- 1. About this report
- 2. Summary of findings
- 3. Methodology
- 4. Representations received
- 5. Detailed findings



# 1. About this report

- 1.1. This report summarises the findings of the consultation on the draft Toad's Hole Valley Supplementary Planning Document (SPD) conducted by Brighton & Hove City Council's Policy, Projects and Heritage team.
- 1.2. This draft SPD is the second stage of a two-step process to prepare planning guidance as referred to in City Plan Part One Policy DA7 Toad's Hole Valley.
- 1.3. The aim of the consultation was to gather views from individuals, statutory planning consultees and businesses and organisations from across the city on how an SPD could best support the successful delivery of development on this strategic greenfield site.
- 1.4. The findings of this consultation have informed the final version of the SPD; and the adoption of this document will be sought from the council's Economic Development & Culture Committee in June 2017.

## 2. Summary of findings

- 2.1. The council received 138 representations half of responses were received via the council's online Consultation Portal (69) and the other half via email (68), with one response being received by hand (1). For a transcript of all representations please see Appendix 1.
- 2.2. The sections and topics outlined in the Draft SPD that attracted most comments are outlined below with a summary of the comments made:

#### Transport and travel

- Importance of reducing impact of THV development on quality of life, road network, air pollution, noise and/or road safety and/or traffic flow upon neighbouring areas and the need to get transport assessment and/or road design, access points and/or mitigation costs right;
- Importance of providing sufficient parking at THV to avoid added pressure/overspill into surrounding areas;
- Suggestions put forward regarding road network, road safety and traffic flow including creating room for buses and/or cycles;
- Importance of delivering improved, new links to SDNP, neighbouring areas and/or city centre in particular for pedestrians and cyclists; and
- Need for public transport improvements to be designed in and secured as early as possible in the development process.

#### Housing

- Support for 40% affordable provision; and
- Concern that density, height and/or numbers identified for THV are not in keeping with surrounding neighbourhoods.

#### Materplanning and landscape-led design

 Support for a garden city / green suburb design approach for the neighbourhood.

#### Public realm and blue-green infrastructure

- Support for securing SNCI restoration/long-term maintenance arrangements and/or protecting wildlife and/or delivering Biosphere objectives; and
- Important that the appropriate amount of park area, open spaces, children play and outdoor sports facilities are provided in the right places, are safe and/or for all age groups as part of a network connecting communities in and around the development.

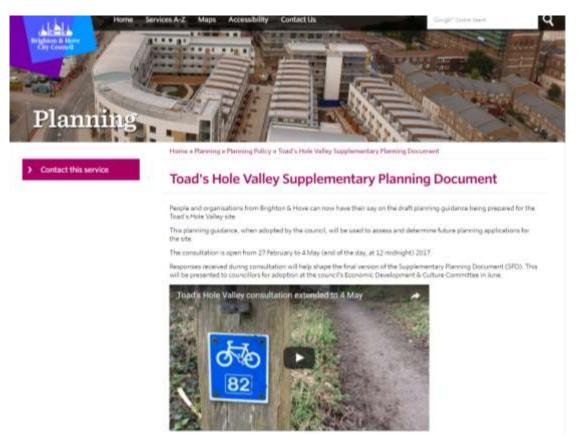
#### Other issues

 Disappointed with technical language used in the document, that there has not been not enough consultation, that detailed design is not provided and/or policy expectations were not met via the SPD.

# 3. Methodology

3.1. The consultation was undertaken between 27 February and 4 May 2017.

- 3.2. The consultation undertaken was guided by the council's adopted Statement of Community Involvement (see Appendix 1)?.
- 3.3. An invitation to comment on the draft SPD was sent via email to 219 individuals; businesses; organisations; community and amenity groups; landowners and developers of the site; elected members; council, district and South Downs National Park (SDNP) officers; and statutory planning consultees interested in the development of the Toad's Hole Valley site.
- 3.4. The consultation was promoted across the city via press release, video, the council's Twitter and Facebook social media outlets and a dedicated webpage displaying information about and the documents relevant to the consultation for viewing and/or downloading.



- 3.5. Printed copies of the draft SPD and accompanying Strategic Environmental Assessment (SEA) were made available in the Jubilee, Hove and Hangleton Libraries.
- 3.6. A staffed exhibition took place on Saturday 18 March in venues close to Toad's Hole Valley at the Hangleton Community Centre from 10am to 1pm and St. Peter's Church, West Blatchington from 1.30pm to 4.30pm. This allowed attendees to view sections of the SPD printed on panels, raise concerns and ask for clarification on aspects of the SPD with council officers to help inform their responses.





- 3.7. Exhibition panels were available for viewing from 20 to 24 March 2017 at the Hove Town Hall Customer Service Centre. The Panels were also available to view electronically on the council's website on the Consultation Portal.
- 3.8. Representations were received via the council's online Consultation Portal, email and Post.

# 4. Representations received

4.1. The council received 138 representations. Of these 69 (51%) representations were submitted online through the council's Consultation Portal and 68 (49%) representations were received via email. One letter was received by hand.



# Toad's Hole Valley Draft Supplementary Planning Document (THV SPD) consultation



People and organisations from across the city have a chance to have their say on draft planning guidance being prepared for the Toads Hole Valley development site which, when adopted by the council, will be used as a guide to assess and determine future planning applications coming forward on the site.

Consultation is from 27 February to 4 May 2017.

Responses received during consultation will help shape the final version of the SPD which will be presented to councillors at the council's Economic Development & Culture Committee in the spring.

A copy of the full Supplementary Planning Document can be found by CLICKING HERE, all appendices by CLICKING HERE and the Strategic Environmental Assessment (SEA) by CLICKING HERE

To make a comment about the Toad Hole Valley Supplementary Planning Document and accompanying Strategic Environmental Assessment (SEA) please select 'start survey' below.

To make a comment about the SEA only please select 'start survey' below and refer to page 2 of the survey



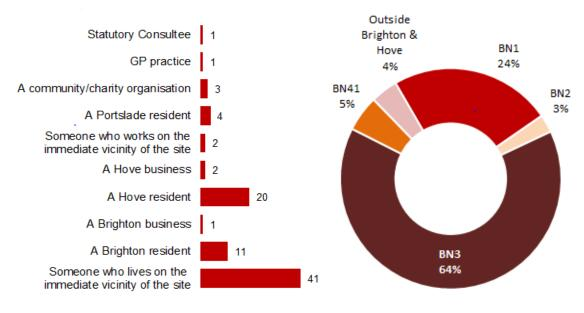
- 4.2. Of the 67 representations received via email, 25 endorsed the representation submitted by the Campaign to Save Toad's Hole Valley (see Appendix 1).
- 4.3. Representations were received from 114 individuals, 16 from organisation representatives, 7 statutory consultees and 1 landowner/developer.
- 4.4. Representations were received from representatives of the following:
  - Bricycles and Cycling UK Brighton and Hove
  - Brighton & Hove Economic Partnership
  - Brighton Area Buswatch
  - Brighton Society
  - Campaign to Protect Rural England Sussex Branch (CPRE Sussex / CPRE Sx)
  - Campaign to Save Toads Hole Valley
  - Friends of the Earth Brighton & Hove
  - Goldstone Valley Residents Association
  - Goldstone Valley Facebook group
  - Hangleton and Knoll Project;
  - Hove Civic Society
  - Hove Park Forum
  - Landowners/Developers of western, largest section of Toad's Hole Valley site;
  - National Trust
  - Regency Society
  - South Downs Society
  - Sussex Wildlife Trust
- 4.5. Representations were received from the following statutory consultees:
  - East Sussex County Council Ecologist;
  - Environment Agency
  - Highways Agency
  - Historic England
  - Natural England
  - South Downs National Park (SDNP) Authority
  - Sport England

## 5. Detailed findings

5.1. For full transcript of representations please refer to Appendix 1.

#### **Consultation Portal**

5.2. Representations received via the Consultation Portal provide information about the respondent. These are summarised below.

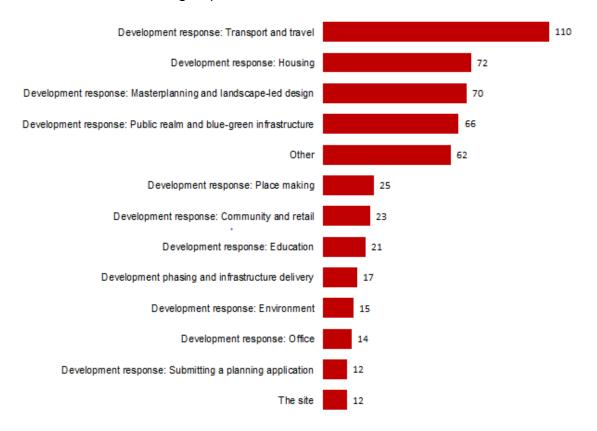


How respondents identified themselves.

Respondents by post code

#### All respondents

5.3. The graph below indicates the sections of the draft SPD respondent comments were grouped under.



# 5.4. The table below outlines in more details the nature of the comments for each of section.

Draft SPD section	Number of representations
The site	
Once in a lifetime opportunity, don't waste it	11
Development response: Submitting a planning application	
Support for list of assessment to identify impact and mitigation	
measures in particular in regard to transport, landscape and	
archeological assessments	15
Development response: Masterplanning and landscape-led	design
Support for garden city / green suburb approach	33
Concerned SPD encourages higher buildings (up to 6 storeys),	
favouring low-rise, low-density options	20_
Support for high quality, excellence architecture, building and	10
landscape-led design Sea views and/or views across the Downs/SDNP must be protected.	19_
and/or additional views need to be identified and included in land	
assessment	17
Support for masterplanning and/or design code approach	10
Masterplan not appropriate	1
Development response: Place making	
Support for multi-function, easily accessed, safe, mixed use and	or
higher-density neighbourhood centre as a focus/for all age group	os 17
Neighbourhood centre not likely to happen and/or appropriate in	0
suburban location	8
Development response: Housing	
Support for 40% affordable provision	. 44
Concerned about density/height/numbers in THV being not in ke	. •
with surrounding neighbourhoods Support for variety of housing types and pricing to include first-tir	<u>26</u>
buyers, houses with gardens and/or local people	19
Support for higher density and/or housing numbers including as	
means of provision of better (bus) services	13
Proposed density seems too low, more housing needed in the ci	ty 1
Concerned about lack of space standards in SPD	1
Objection to 50%, 3 bed targets when other housing types are no	eeded. 1
Development response: Office	
Support for modern office facilities	7
Is office accommodation really needed?	6
Development response: Education	
Support for school on site and/or concerned about lack of school	
facilities other than sixth form entry one.	18
Provide indoor sports facilities community can use too, in particu young people	ılar 4
young people	4

Development response: Community and retail	
Support for community/SDNP facilities and/or surgery	22
Support for church and/or religious facilities on site	1
	ı
Development response: Environment	
Support for high standards of sustainable development in general and	
new energy solutions/buildign design in particular	16
Development response: Transport and travel	
Concerned with impact of development on quality of life, road network,	
air pollution and/or road safety and/or flow. Getting transport	
assessment and/or road design, access points and mitigation costs	
right is vital to reducing impact.	71
Concern with parking due to current and/or added pressure and	
potential for overspill into surrounding areas.	56
Road design suggestions/preferences put forward to address road	
safety and traffic flow including room for buses and/or cycles.	44
Support for improved, new links to SDNP, neighbouring areas and/or	
city centre in particular for pedestrians and cyclists.	41
Public transport improvements should be secured, ideally via SPD and	
as early as possible	36
Concerned about the cumulative impact of non-residential uses as	
traffic generators and/or parking demand and/or Court Farm	
development	23
New development should explore ways to use underground car parking	3
Development response: Public realm and blue-green	
infrastructure	
Support for securing SNCI restoration/long-term maintenance	
Support for securing SNCI restoration/long-term maintenance arrangements and/or protecting wildlife and/or delivering Biosphere	
Support for securing SNCI restoration/long-term maintenance arrangements and/or protecting wildlife and/or delivering Biosphere objectives	44
Support for securing SNCI restoration/long-term maintenance arrangements and/or protecting wildlife and/or delivering Biosphere objectives  Important appropriate amount of park area, open spaces, children play	44
Support for securing SNCI restoration/long-term maintenance arrangements and/or protecting wildlife and/or delivering Biosphere objectives  Important appropriate amount of park area, open spaces, children play and outdoor sports facilities are provided in the right places, are safe	44
Support for securing SNCI restoration/long-term maintenance arrangements and/or protecting wildlife and/or delivering Biosphere objectives  Important appropriate amount of park area, open spaces, children play and outdoor sports facilities are provided in the right places, are safe and/or for all age groups as part of a network connecting communities	
Support for securing SNCI restoration/long-term maintenance arrangements and/or protecting wildlife and/or delivering Biosphere objectives  Important appropriate amount of park area, open spaces, children play and outdoor sports facilities are provided in the right places, are safe and/or for all age groups as part of a network connecting communities in and around the development.	44 25
Support for securing SNCI restoration/long-term maintenance arrangements and/or protecting wildlife and/or delivering Biosphere objectives  Important appropriate amount of park area, open spaces, children play and outdoor sports facilities are provided in the right places, are safe and/or for all age groups as part of a network connecting communities in and around the development.  Support for introduction of trees, wildlife and/or biodiversity links across	
Support for securing SNCI restoration/long-term maintenance arrangements and/or protecting wildlife and/or delivering Biosphere objectives  Important appropriate amount of park area, open spaces, children play and outdoor sports facilities are provided in the right places, are safe and/or for all age groups as part of a network connecting communities in and around the development.  Support for introduction of trees, wildlife and/or biodiversity links across site and with SDNP and/or Three Cornered Copse and other green	25
Support for securing SNCI restoration/long-term maintenance arrangements and/or protecting wildlife and/or delivering Biosphere objectives  Important appropriate amount of park area, open spaces, children play and outdoor sports facilities are provided in the right places, are safe and/or for all age groups as part of a network connecting communities in and around the development.  Support for introduction of trees, wildlife and/or biodiversity links across site and with SDNP and/or Three Cornered Copse and other green spaces around the site	
Support for securing SNCI restoration/long-term maintenance arrangements and/or protecting wildlife and/or delivering Biosphere objectives  Important appropriate amount of park area, open spaces, children play and outdoor sports facilities are provided in the right places, are safe and/or for all age groups as part of a network connecting communities in and around the development.  Support for introduction of trees, wildlife and/or biodiversity links across site and with SDNP and/or Three Cornered Copse and other green spaces around the site  Concerned about contamination of the aquifer and/or flood/drainage	25 14
Support for securing SNCI restoration/long-term maintenance arrangements and/or protecting wildlife and/or delivering Biosphere objectives  Important appropriate amount of park area, open spaces, children play and outdoor sports facilities are provided in the right places, are safe and/or for all age groups as part of a network connecting communities in and around the development.  Support for introduction of trees, wildlife and/or biodiversity links across site and with SDNP and/or Three Cornered Copse and other green spaces around the site	25
Support for securing SNCI restoration/long-term maintenance arrangements and/or protecting wildlife and/or delivering Biosphere objectives  Important appropriate amount of park area, open spaces, children play and outdoor sports facilities are provided in the right places, are safe and/or for all age groups as part of a network connecting communities in and around the development.  Support for introduction of trees, wildlife and/or biodiversity links across site and with SDNP and/or Three Cornered Copse and other green spaces around the site  Concerned about contamination of the aquifer and/or flood/drainage issues	25 14
Support for securing SNCI restoration/long-term maintenance arrangements and/or protecting wildlife and/or delivering Biosphere objectives  Important appropriate amount of park area, open spaces, children play and outdoor sports facilities are provided in the right places, are safe and/or for all age groups as part of a network connecting communities in and around the development.  Support for introduction of trees, wildlife and/or biodiversity links across site and with SDNP and/or Three Cornered Copse and other green spaces around the site  Concerned about contamination of the aquifer and/or flood/drainage issues  Development phasing and infrastructure delivery	25 14
Support for securing SNCI restoration/long-term maintenance arrangements and/or protecting wildlife and/or delivering Biosphere objectives  Important appropriate amount of park area, open spaces, children play and outdoor sports facilities are provided in the right places, are safe and/or for all age groups as part of a network connecting communities in and around the development.  Support for introduction of trees, wildlife and/or biodiversity links across site and with SDNP and/or Three Cornered Copse and other green spaces around the site  Concerned about contamination of the aquifer and/or flood/drainage issues  Development phasing and infrastructure delivery  Critical to secure timely delivery and provide adequate resources to	25 14
Support for securing SNCI restoration/long-term maintenance arrangements and/or protecting wildlife and/or delivering Biosphere objectives  Important appropriate amount of park area, open spaces, children play and outdoor sports facilities are provided in the right places, are safe and/or for all age groups as part of a network connecting communities in and around the development.  Support for introduction of trees, wildlife and/or biodiversity links across site and with SDNP and/or Three Cornered Copse and other green spaces around the site  Concerned about contamination of the aquifer and/or flood/drainage issues  Development phasing and infrastructure delivery	25 14
Support for securing SNCI restoration/long-term maintenance arrangements and/or protecting wildlife and/or delivering Biosphere objectives  Important appropriate amount of park area, open spaces, children play and outdoor sports facilities are provided in the right places, are safe and/or for all age groups as part of a network connecting communities in and around the development.  Support for introduction of trees, wildlife and/or biodiversity links across site and with SDNP and/or Three Cornered Copse and other green spaces around the site  Concerned about contamination of the aquifer and/or flood/drainage issues  Development phasing and infrastructure delivery  Critical to secure timely delivery and provide adequate resources to support development in the long-term in particular with regards to maintenance	25 14 11
Support for securing SNCI restoration/long-term maintenance arrangements and/or protecting wildlife and/or delivering Biosphere objectives  Important appropriate amount of park area, open spaces, children play and outdoor sports facilities are provided in the right places, are safe and/or for all age groups as part of a network connecting communities in and around the development.  Support for introduction of trees, wildlife and/or biodiversity links across site and with SDNP and/or Three Cornered Copse and other green spaces around the site  Concerned about contamination of the aquifer and/or flood/drainage issues  Development phasing and infrastructure delivery  Critical to secure timely delivery and provide adequate resources to support development in the long-term in particular with regards to maintenance  Other	25 14 11
Support for securing SNCI restoration/long-term maintenance arrangements and/or protecting wildlife and/or delivering Biosphere objectives  Important appropriate amount of park area, open spaces, children play and outdoor sports facilities are provided in the right places, are safe and/or for all age groups as part of a network connecting communities in and around the development.  Support for introduction of trees, wildlife and/or biodiversity links across site and with SDNP and/or Three Cornered Copse and other green spaces around the site  Concerned about contamination of the aquifer and/or flood/drainage issues  Development phasing and infrastructure delivery  Critical to secure timely delivery and provide adequate resources to support development in the long-term in particular with regards to maintenance  Other  Disappointed with technical language used, not enough consultation,	25 14 11
Support for securing SNCI restoration/long-term maintenance arrangements and/or protecting wildlife and/or delivering Biosphere objectives  Important appropriate amount of park area, open spaces, children play and outdoor sports facilities are provided in the right places, are safe and/or for all age groups as part of a network connecting communities in and around the development.  Support for introduction of trees, wildlife and/or biodiversity links across site and with SDNP and/or Three Cornered Copse and other green spaces around the site  Concerned about contamination of the aquifer and/or flood/drainage issues  Development phasing and infrastructure delivery  Critical to secure timely delivery and provide adequate resources to support development in the long-term in particular with regards to maintenance  Other  Disappointed with technical language used, not enough consultation, detailed design is not provided, and/or delivery of policy expectations.	25 14 11
Support for securing SNCI restoration/long-term maintenance arrangements and/or protecting wildlife and/or delivering Biosphere objectives  Important appropriate amount of park area, open spaces, children play and outdoor sports facilities are provided in the right places, are safe and/or for all age groups as part of a network connecting communities in and around the development.  Support for introduction of trees, wildlife and/or biodiversity links across site and with SDNP and/or Three Cornered Copse and other green spaces around the site  Concerned about contamination of the aquifer and/or flood/drainage issues  Development phasing and infrastructure delivery  Critical to secure timely delivery and provide adequate resources to support development in the long-term in particular with regards to maintenance  Other  Disappointed with technical language used, not enough consultation, detailed design is not provided, and/or delivery of policy expectations.  Principle and/or parameters of development questioned and/or	25 14 11 17 24
Support for securing SNCI restoration/long-term maintenance arrangements and/or protecting wildlife and/or delivering Biosphere objectives  Important appropriate amount of park area, open spaces, children play and outdoor sports facilities are provided in the right places, are safe and/or for all age groups as part of a network connecting communities in and around the development.  Support for introduction of trees, wildlife and/or biodiversity links across site and with SDNP and/or Three Cornered Copse and other green spaces around the site  Concerned about contamination of the aquifer and/or flood/drainage issues  Development phasing and infrastructure delivery  Critical to secure timely delivery and provide adequate resources to support development in the long-term in particular with regards to maintenance  Other  Disappointed with technical language used, not enough consultation, detailed design is not provided, and/or delivery of policy expectations.	25 14 11

identifies opportunities for development and potentially provides greater	
certainty for communities and developers	
Comments regarding and/or unsuitable comparisons made with other	
developments in the city (NEQ, Preston Barracks, Court Farm,	
Churchill Square, Jubilee Square)	14
Panel exhibition attended and/or useful	5
Important to minimise disruption during construction	6
Problem with the website when responding	5
Exhibition a waste of time or not enough as a means of communicating	
with stakeholders	3
Co-operation of the land owner with the council and potential	
developers will be of paramount importance	1
SPD considered unlawful and not needed, City Plan Policies are	
sufficient.	1



